

ACTIVITY BOOK










TriMet provides bus, light rail and commuter rail service in the Portland region.

Our transportation options connect people with their community, while easing traffic congestion and reducing air pollution — making our region a better place to live.




Decipher the scrambled words below.

Use the letters in the numbered boxes to decode the final message.

STI	ANT	R											
	1			S									
HIG	STL	AIR	RL.										
			Н				A 2	2					
ERE	SIB	G											
			3		Е								
ROI	NGE	0											
	R	4											
PR/	ΙΟΤΑ	.ND				_							
Р			5										
SW	OAL	RCK	S			'	,	_					
	6		S										
KLI	MUI	T		ı					ı				
			7	K									
МО	UTM	IEC					_						
		8	М										
СНІ	EED	ULS					_						
	С						9						
STO	· DINT	TAF	PAPO	TNC				J					
				S				10					
_·		1	1	I				1	1	l	1	1	1
Fina	al Me	essa	ge:	_			ı	ı	I	1	1		





TriMet is Safety First!

Please don't bike, skate or play around bus stops or at MAX stations.

Follow the signals, look both ways and only cross the street or MAX tracks at designated crossing areas.

MAX needs plenty of time to stop — don't try to cut in front of a moving train!

Stand behind the white bumpy strip at MAX stations while waiting for the train to arrive.

Stay seen when it's dark out by wearing flashing lights or reflective clothing.

Hang onto the handrails to avoid falling while the bus or train is starting and stopping.



Find the hidden words

Τ C Ν Ε R S K G Υ I \bigcirc G \bigcirc Т R L 0 Ν L П G Н Т Α 1 L K Н R K Χ K Ī Ε Α R ı 0 V Χ C0 0 Α Т S U G R W В Ν Α Т Ι Α Ρ Q Ν S S Ι K S Q R U M R F 0 1 В S S M Η S Α 0 Χ D Ν Ε Т Α В Υ Ρ S Ε \bigcirc Ν R I R M 0 D S Н Q I 0 R C Q 0 M Α Т L Н W Ν S R D G CM CΑ P R Τ Т Α 0 L Α C0 D U Ε R I R Ε M В U Ι Α Α Н I Α K L S Н Α Χ Ε V R W \bigcirc I Α D Т R R S Ν Ν Χ D D В I 0 -Α L I Z S U W E Α L Ρ D 0 Ν L 0Н W I R ı Н Α L D L Н U Ε В Ν G Т Т E Ν G S S I I P \cap Т V

BEAVERTON
BRIDGES
BUS
COMMUTE
CROSSWALK
GRESHAM
HILLSBORO
HOP FASTPASS
LIGHT RAIL

MAX
OREGON CITY
PORTLAND
RAILROAD TRACKS
SCHEDULE
STOP SIGN
TILIKUM CROSSING
TRANSIT
TRANSPORTATION

Tilikum Crossing

The first bridge of its kind in the U.S., Tilikum Crossing carries MAX Orange Line trains, buses, streetcars, cyclists and pedestrians over the Willamette River.


Only bus, MAX, bikes and people can cross over Tilikum Crossing — no cars allowed!

Tilikum means "people", "tribe" and "relatives" in Chinook Wawa — an international language that was used by the first Oregonians.



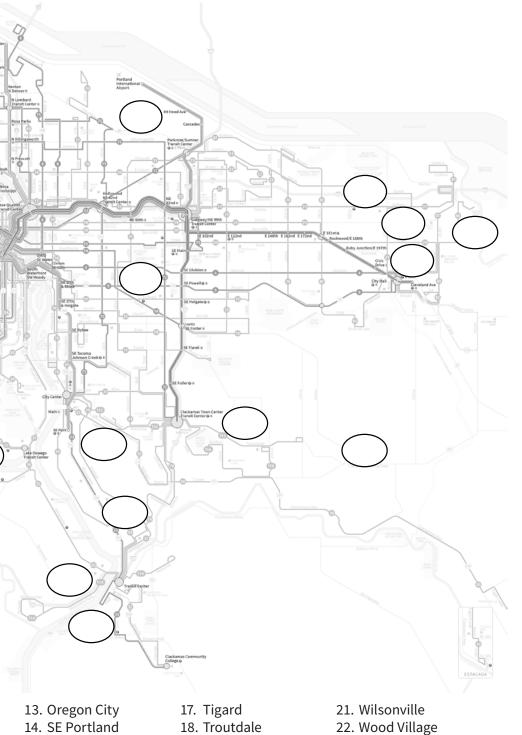
Find the route to Tilikum Crossing












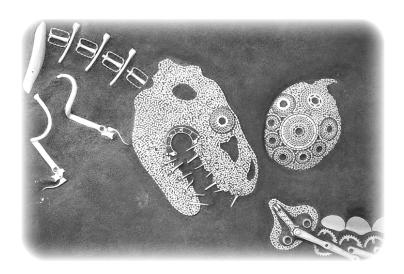
- 15. Sherwood
- 16. SW Portland
- 19. Tualatin
- 20. West Linn



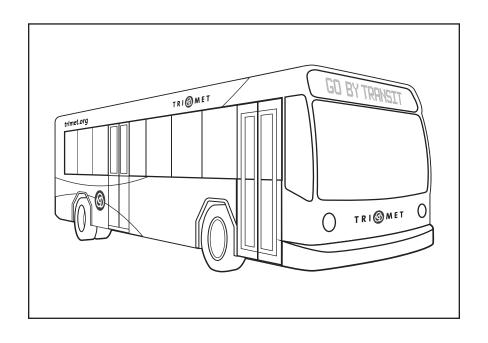
While you are traveling on TriMet, be sure to look for many amazing works of art all around you.

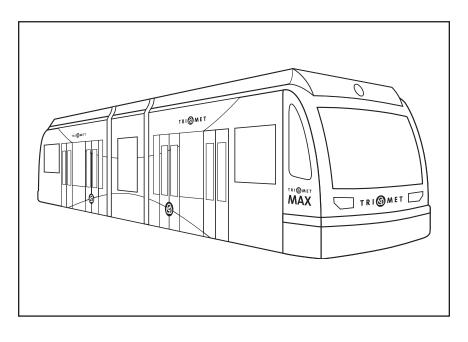
The TriMet Public Art Program integrates permanent and temporary art works into the public transit system — celebrating the contributions of public transportation and recognizing the cultural richness in our region.

Learn more about the Public Art Program: trimet.org/publicart.










	1
<u>Across</u>	
5. What you check to know when buses and trains will arrive6. Carrying people or goods from one place to another	
7. Largest city in Oregon	_
 Area pedestrians use at an intersection often indicated by stripes MAX Line that connects Hillsboro, Beaverton, Portland City 	·
Center, East Portland and Gresham	
13. MAX Line that connects Portland International Airport,	
E/NE Portland, Portland City Center and Beaverton	
2	
\vdash	
3 4	
5 6 6	
\vdash	
7 8 8	\neg
	_
Down	
I 9 ——	method of travel
1 1 1 1 1	hat connects Oak
	waukie, SE Portland, State University and
	City Center
3. MAX Line	that connects the
	ter, N/NE Portland,
	City Center and State University
4. MAX Line that connects Clackamas,	
Portland City Center and Portland Si	tate University
8. Bridge that is only for transit, bikes a	
9. Motor vehicle carrying passengers o on a fixed route	n tne road usually
13 10. Abbreviation for Metropolitan Area E	Express
11. A person who travels to work or scho	
	Answers on next page.





Down: 1. Transportation 2. Orange 3. Yellow 4. Green 8. Tilikum 9. Bus 10. MAX 11. Commuter Across: 5. Schedule 6. Transit 7. Portland 11. Crosswalk 12. Blue 13. Red

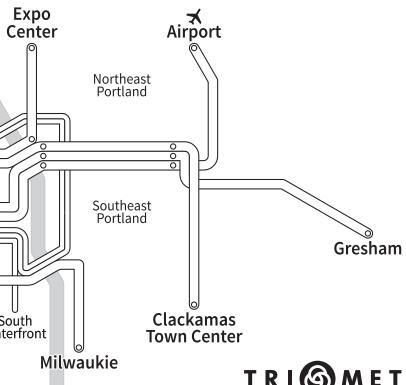
Unscramble the color of each MAX Line and write it next to its correct route then color in the map

Hillsboro/City Center/Gresham	1
Clackamas/City Center/PSU	
Milwaukie/City Center	MILLAMETTE
	Northwest Portland PSU PSU Water Part Portland PSU

RGANOE DRE LWEYLO ERENG ELUB

Airport/City Center/Beaverton

Expo Center/City Center/PSU



TRI MET Rail System

Available in other formats.

Connect with us











Book design by:

Created May 2018